Board of Education Meeting #8

February 11, 2021

Scope

Site & Building Concept Plans

Budget

Conceptual Level Estimates

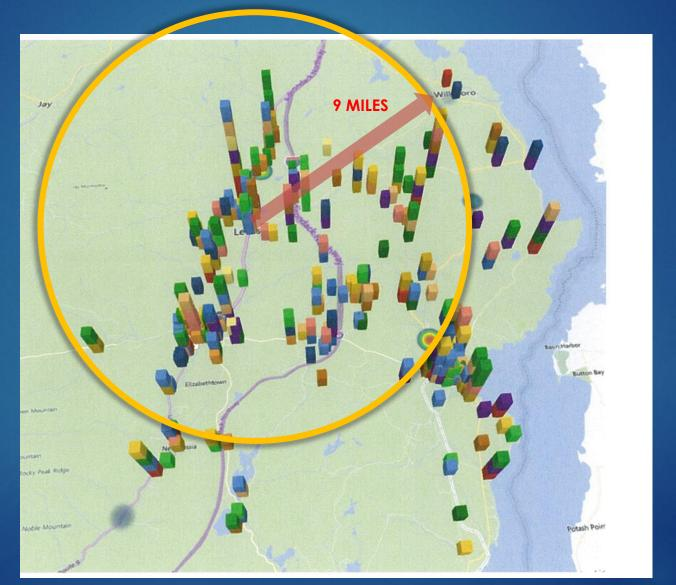
Schedule

What's Next?



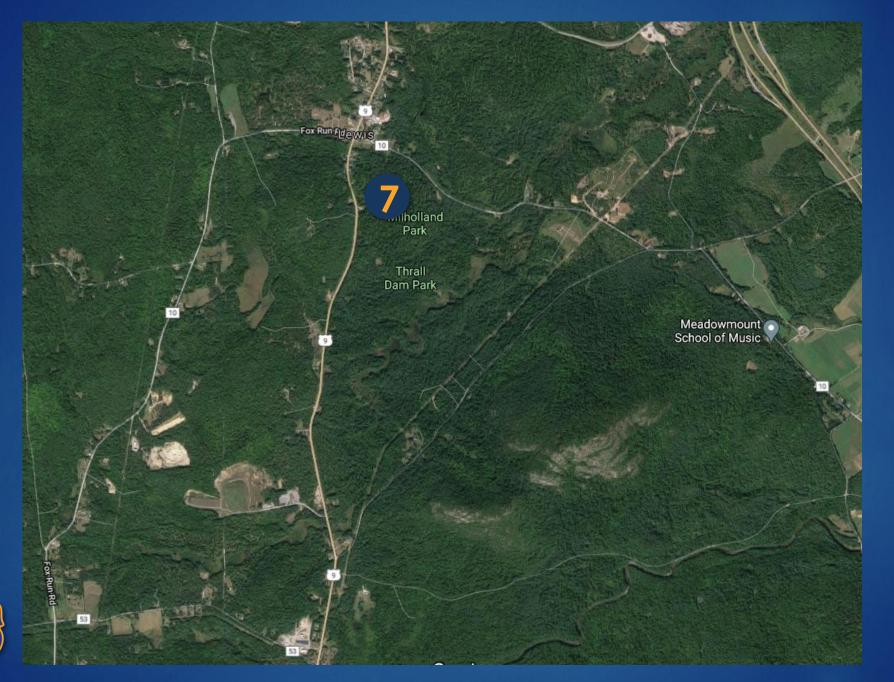


Student Population Distribution









Site #7
Thrall Dam Park











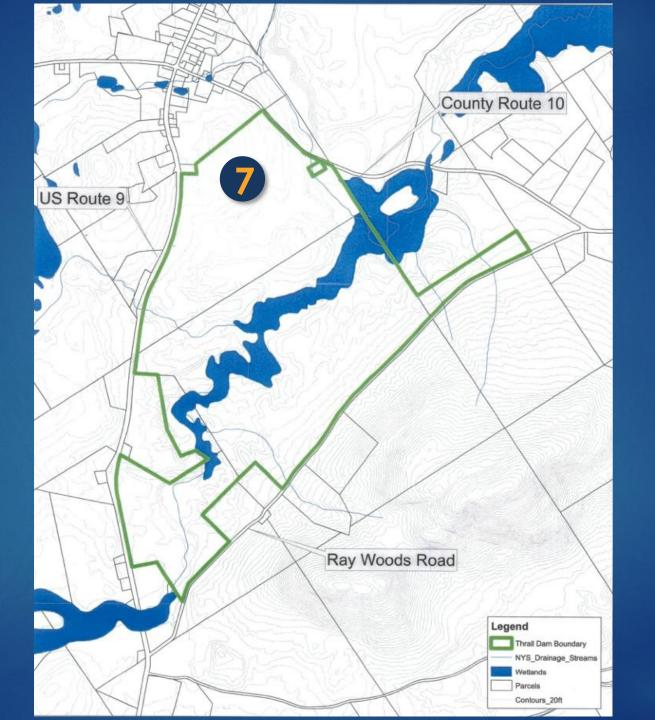




Site #7 Thrall Dam Park



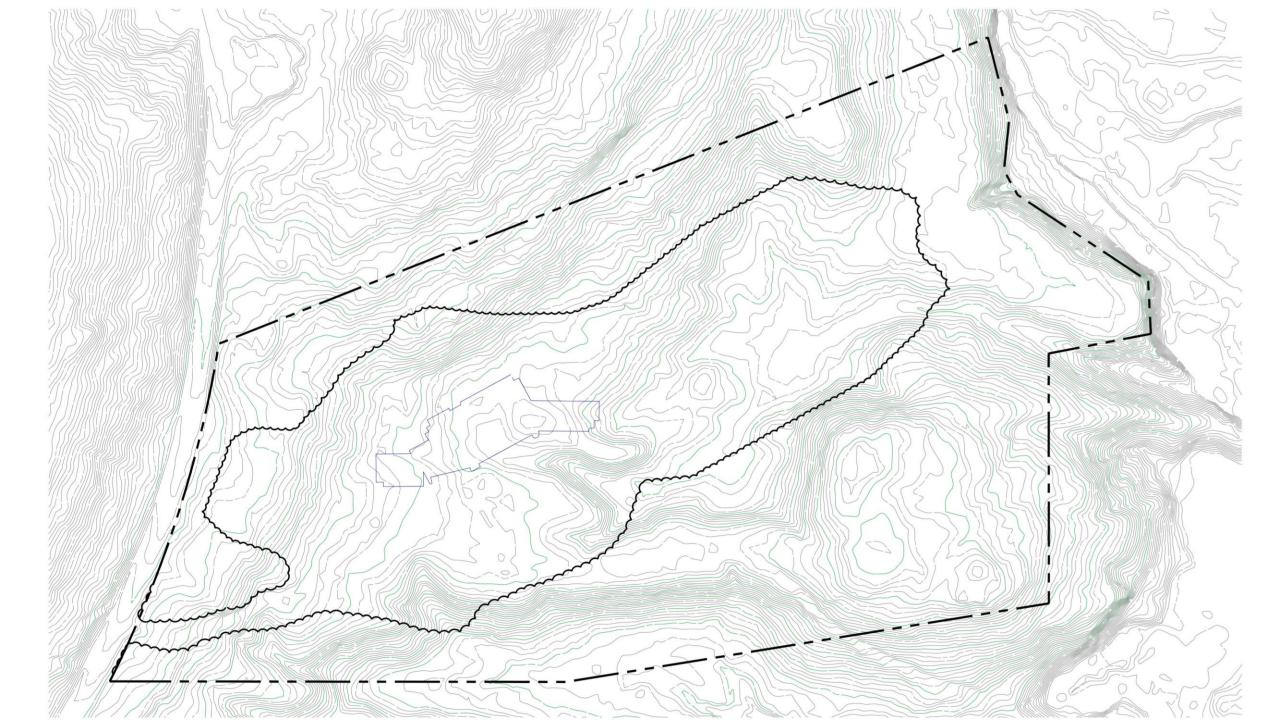


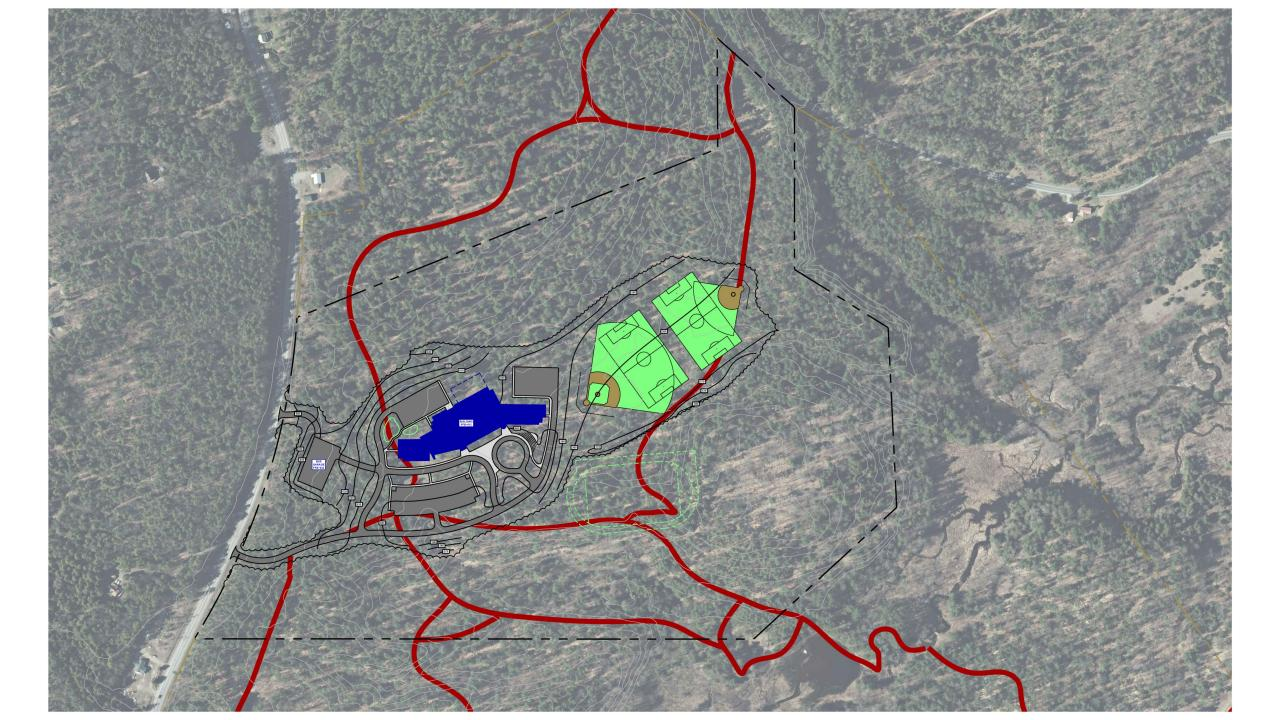


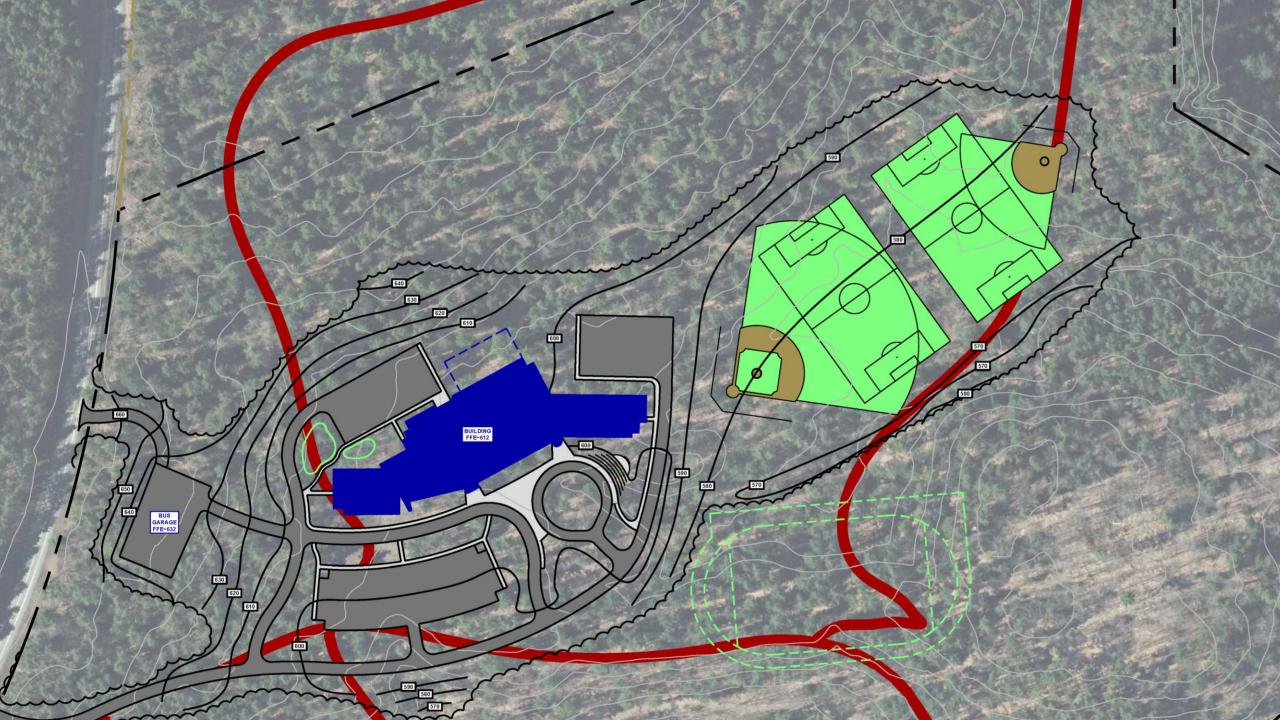




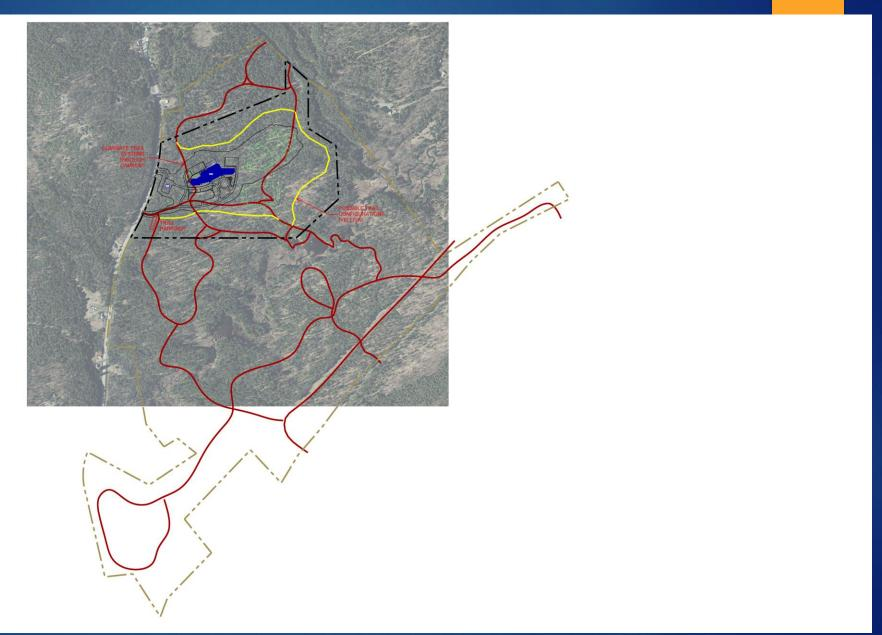






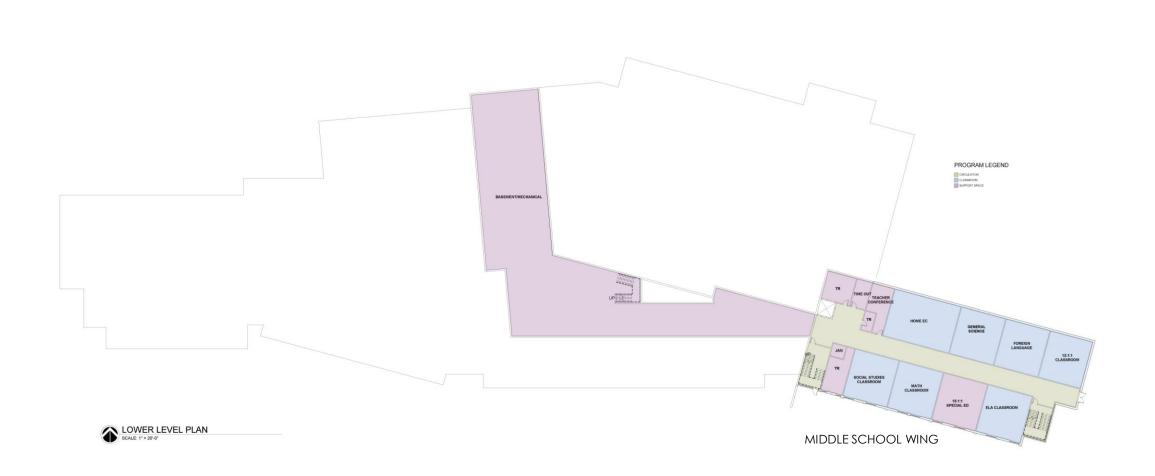


Trail System Study









OVERALL SOUTH ELEVATION

SOME THE STREET

PARTIAL SOUTH ELEVATION SCALE: 1/8" = 1'-0"



PARTIAL SOUTH ELEVATION SCALE: 1/8" = 1'-0"



PARTIAL SOUTH ELEVATION SCALE: 1/8' = 1'-0'



Pre-Referendum Planning Meetings

March

- 11: BOE Meeting
- 17: Virtual Community Forum 6:00
- 25: Facilities Committee Meeting (5:00-6:30) followed by Community Forum (6:30-8:00)

April

- 15: BOE Meeting
- 21: Virtual Community Forum 6:00
- 22: Facilities Committee Meeting (5:00-6:30) followed by Community Forum (6:30-8:00)

May

- 11: BOE Meeting
- 19: Virtual Community Forum 6:00
- 20: Facilities Committee Meeting (5:00-6:30) followed by Community Forum (6:30-8:00)

June

- 10: BOE Meeting
- 16: Virtual Community Forum 6:00
- 17: Facilities Committee Meeting (5:00-6:30) followed by Community Forum (6:30-8:00)
- Vote: week of 6/21

Board of Education Meeting #8

February 11, 2021

What's Next?

- Commission Boundary Survey and Archaeological Study
- Investigate Utility Connections and Site Access
- Further Develop Site and Floor Plans
- Develop Building Sections & Elevations
- Prepare Concept Level Estimates
- Firm Up Property Transfer
- Initiate DEIS and Permit Applications
- Facilities Committee Meet, February 25, 2021
- Submit Preliminary Data to SED
- Community Virtual Update, March 17, 2021





Boquet Valley CSD 2020-064 Pre-development and Major Site Expenses 12.07.20 max purchase price to equate to Thrall Dam property value **Parcel** location acreage Youngs Road, Westport 57.5 350000 200000 250000 150000 250000 150000 300000 1900000 -675000 Brainards Forge Rd, Lewis 6 69.6 -545000 370000 250000 150000 1000000 1770000 Thrall Dam Park, Lewis 100 350000 350000 60000 300000 1225000 15000 150000 assumes land is free and County provides clearing Westport Facility develop adjacent Town property for play fields Elizabethtown Facilty purchase acreage off campus for play fields

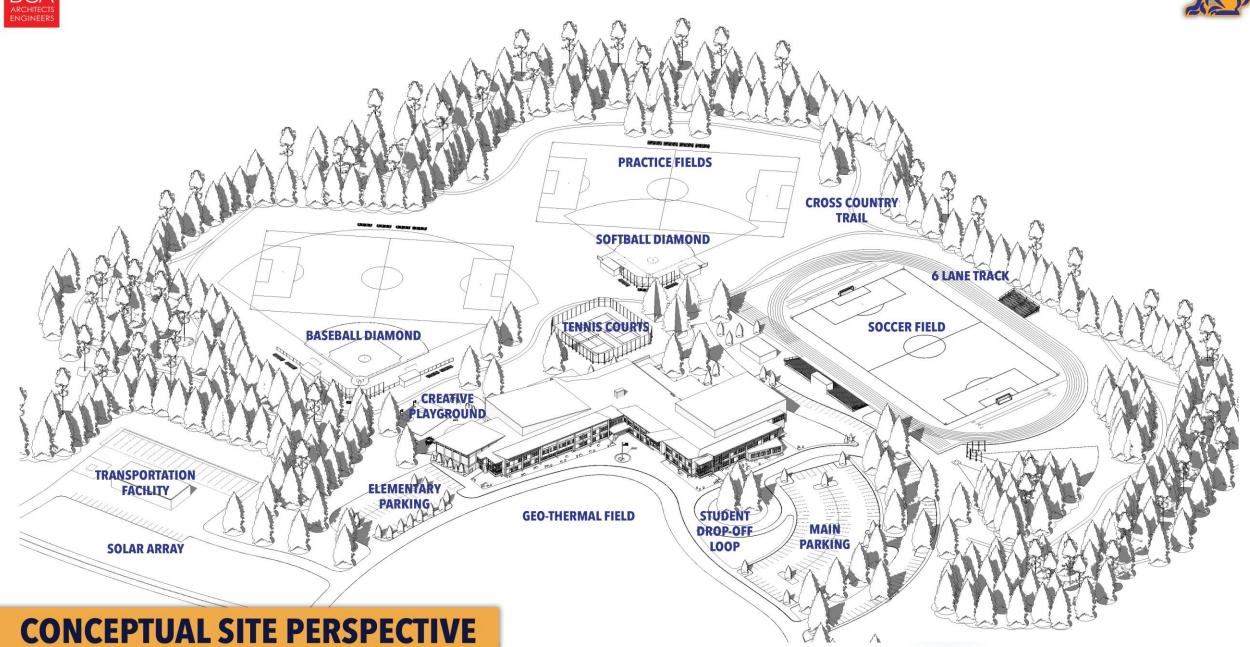


Pre-development Cost Analysis















CONCEPTUAL PROJECT SCHEDULE

Visioning, Site Selection, and Conceptual Designs

SED Review Meeting Stakeholder Interviews

Facilities Committee Review

Design and Budget Development

Board of Education Update Facilities Committee Review

Refinement of Concept Design Scope and Budgets Finalized Bond Resolution Preparation

SEQR Determination

Establish Voter Referendum Date

Voter Information Period

Voter Referendum

Preliminary Design Phase Facilities Committee Review Board of Education Update Preliminary SED Submission

Final Design Phase

Facilities Committee Review Board of Education Update

SED Submission

SED Approval

Bid Opening

Contract Award

Site Mobilization - Site Preparation (fast tracked) Site Mobilization - Building Construction

Commissioning

Occupy Building

Project Closeout

April - July 2020

May 2020 June 2020 July 2020

July – January 2021 August 2020

December 2020

January – February 2021

February 2021 MARCH
February 2021 APRIL
February 2021 APRIL
March 2021 APRIL
February - May 2021 MAY

May 2021 JUNE

June – August 2021 August 2021 September 2021 September 2021

October 2021 - August 2022

July 2022 August 2022

September 2022

December 2022

February 2023

March 2023 **April 2022**

April 2023

July - August 2024

July - August 2024

December 2024

Boquet Valley CSD 2020-064 08.30.20 Site Selection Matrix Parcel Description Comments County Rte 8, Elizabethtown Brainards Forge Rd, Elizabethtown rural use high yes Poor site access conditions 105 Brainards Forge Rd, Elizabethtown rural use wooded Youngs Road, Westport low intensity wooded Brainards Forge Rd, Elizabethtown rural use wooded medium 249 Brainards Forge Rd, Elizabethtown 202.7 rural use wooded NYS Rte 9, Elizabethtown hill side site wooded hamlet 22.8 wooded US Rte 9 hamlet wooded NYS Rte 9. Elizabethtown 53.3 low intensity Bisected by electric utility wooded 770 Stoverville Road, Lewis 14.5 rural use wooded Western property line abutts 87 off ramp and is visable Stoversville Road, Lewis 26.31 from 87 corridor resource meadow Stoversville Road, Lewis meadow/ Brainards Forge Rd, Lewis 2Ph rural use wetlands delta Wood lot buffers 87 from view, Black River flood zone, wooded 7 Thrall Dam Park County would donate property and clear land. park land wooded medium could incorporate fairgrounds acreage to expand site Westport Facility Elizabethtown Facilty lacks adequate area for sports fields



Site Selection Analysis

